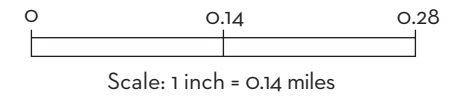


















CARRIAGE HILL METROPARK • PARK MAP



HIKING TRAILS HORSE TRAILS

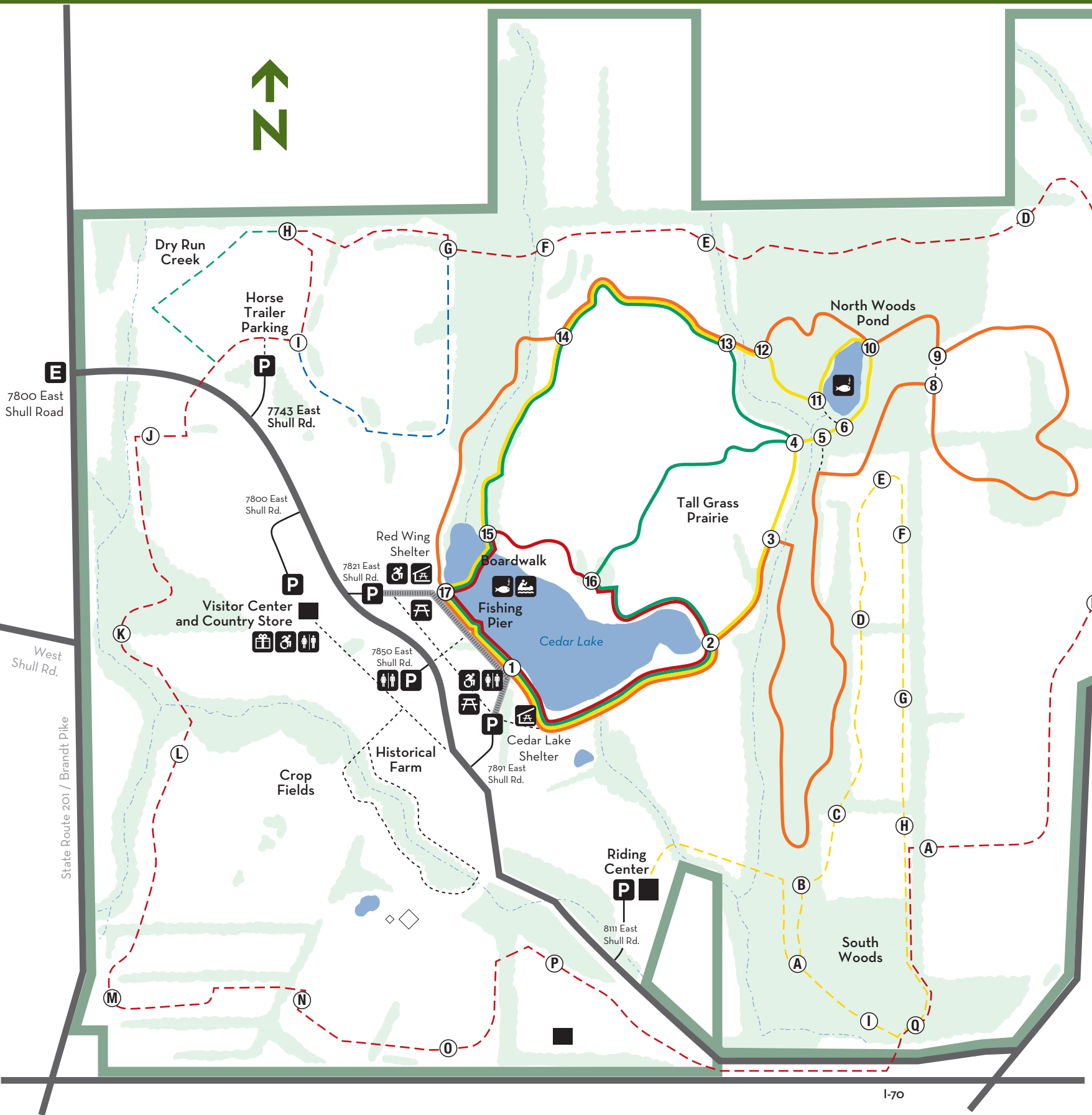
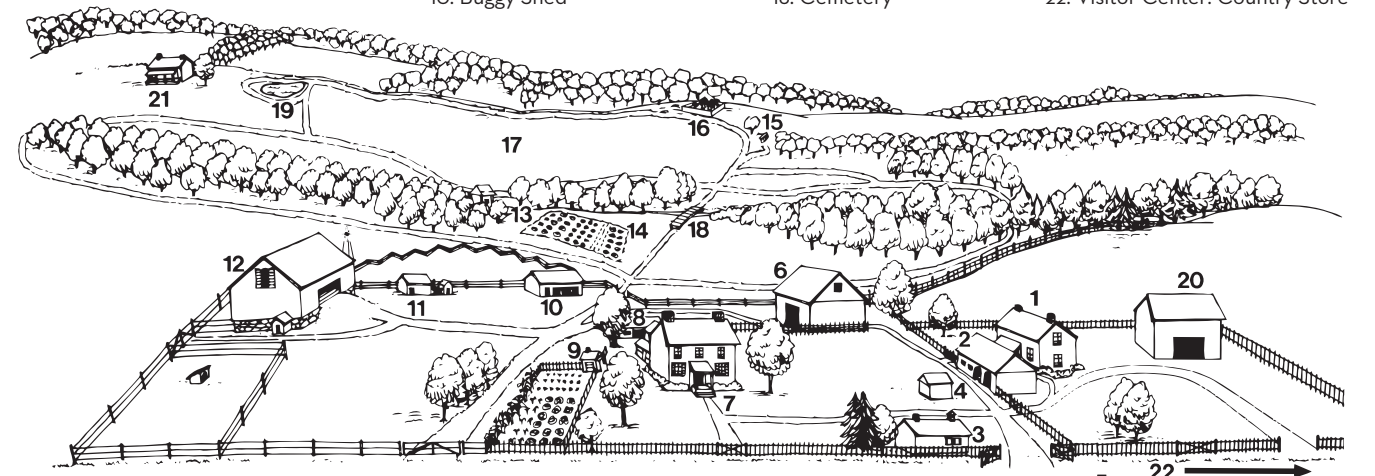
- | | |
|--|---|
|  Yellow Trail = 0.7 miles |  Red Trail |
|  Red Trail = 0.5 miles |  Green Trail |
|  Blue Trail = 1.3 miles |  Yellow Trail |
|  Orange Trail = 1.3 miles |  Blue Trail |
|  Trail Intersection |  Location Marker |

LEGEND

- | | | | |
|---|---|--|---|
|  Entrance |  Reservable Shelter |  Woods |  Park Road |
|  Parking |  Wheelchair Accessible |  Water |  Park Boundary |
|  Restrooms |  Picnic Area |  Stream |  Public Road |
|  Fishing |  Gift Shop |  Access Trail | |
|  Paddling | | | |

HISTORICAL FARM

- | | | | |
|--------------------------|------------------------------|-------------------------|-----------------------------------|
| 1. Original Log House | 5. Restroom | 11. Poultry House | 17. Crop Demonstrations |
| 2. Engine Shed/Wood Shop | 6. Log Barn | 12. Bank Barn | 18. Kingpost Bridge |
| 3. Blacksmith Shop | 7. Daniel Arnold House | 13. Sawmill Site | 19. Farm Pond |
| 4. Icehouse | 8. Summer Kitchen/Wash House | 14. Truck Patch | 20. Display Barn |
| | 9. Bake Oven/Kitchen Garden | 15. Equipment Graveyard | 21. Joseph Arnold House |
| | 10. Buggy Shed | 16. Cemetery | 22. Visitor Center, Country Store |



Five Rivers MetroParks supports the Americans with Disabilities Act by making reasonable accommodations in serving individuals with disabilities. Programs and facilities are offered on a non-discriminatory basis. If accommodations are needed, please call (937) 275-PARK (7275) at least one week in advance. Five Rivers MetroParks is an Equal Opportunity Employer